




# Calculation Actual and Potential Evapotranspiration by developing a Tool for MODIS Product - MOD16A2

Nasrin Salehnia, Sohrab Kolsoumi, Muhammad Habib Ur Rahman, Asmat Ullah, Atena Pezeshki, Bita Banezhad, Jafar Mirzadeh



8th Oct. 2018

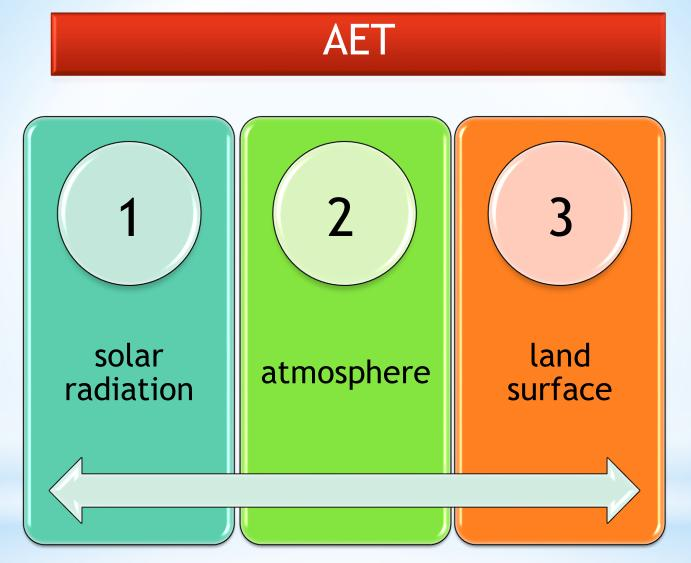
International Conference, Climate Smart Agriculture: the Way of Farming for 21st Century



#### Introduction

 Monitoring and estimating of daily evapotranspiration (ET) is vital and necessary for allocating and managing water resources in agricultural areas.

Actual evapotranspiration (AET) is the quantity of water that is actually removed from a surface due to the processes of evaporation and transpiration.



Estimating and calculating the value of AET is complex and not an easy process.



## Our objective

 To develop a complete tool for extracting different data from MOD16A2 products and analyzing the data

 Test the tool on a specific sugarcane field in the southwest of Iran.

# ET measurement techniques







#### **Material and Methods**

 The MOD16A2 product includes actual evapotranspiration (AET), latent heat flux (LE), potential evapotranspiration (PET) and potential latent heat flux (PLE) datasets at 1 km spatial resolution, for 8-day, monthly and annual intervals.

The 8-day ET is the sum of ET during these 8-day time periods. We used the year of 2015 on a daily scale and 8-day intervals.

There are two fundamental concepts in calculation evapotranspiration's concepts in MOD16:

> Energy Partitioning Logic



Penman-Monteith Logic.

### **Equations**

$$H = \rho C_p \frac{T_s - T_a}{r_a}$$

$$\lambda E = \frac{\rho C_p (e_{sat} - e)}{\lambda (r_a + r_s)}$$

$$A' = R_{net} - \Delta S - G = H + \lambda E$$

The second equation is the Penman-Monteith that

$$\lambda E = \frac{sA' + \rho C_p \frac{VPD}{r_a}}{s + \gamma \left(1 + \frac{r_s}{r_a}\right)}$$

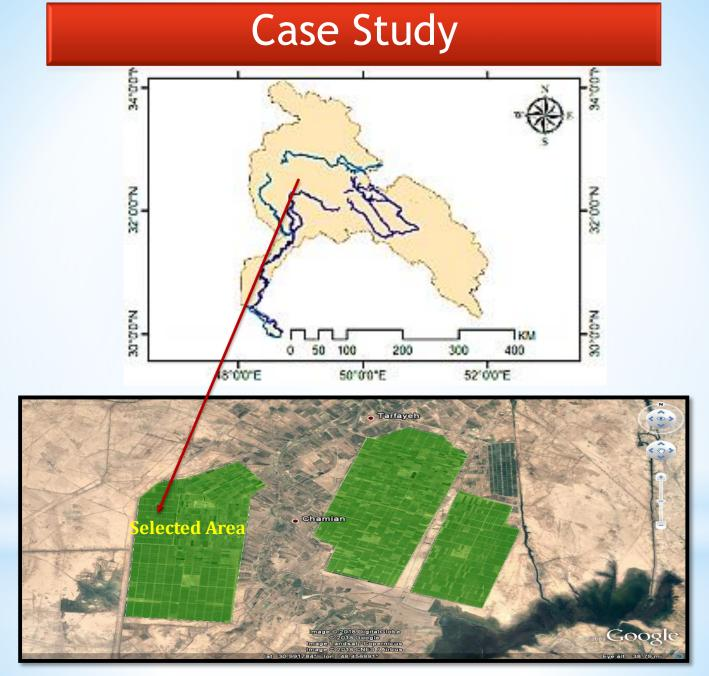
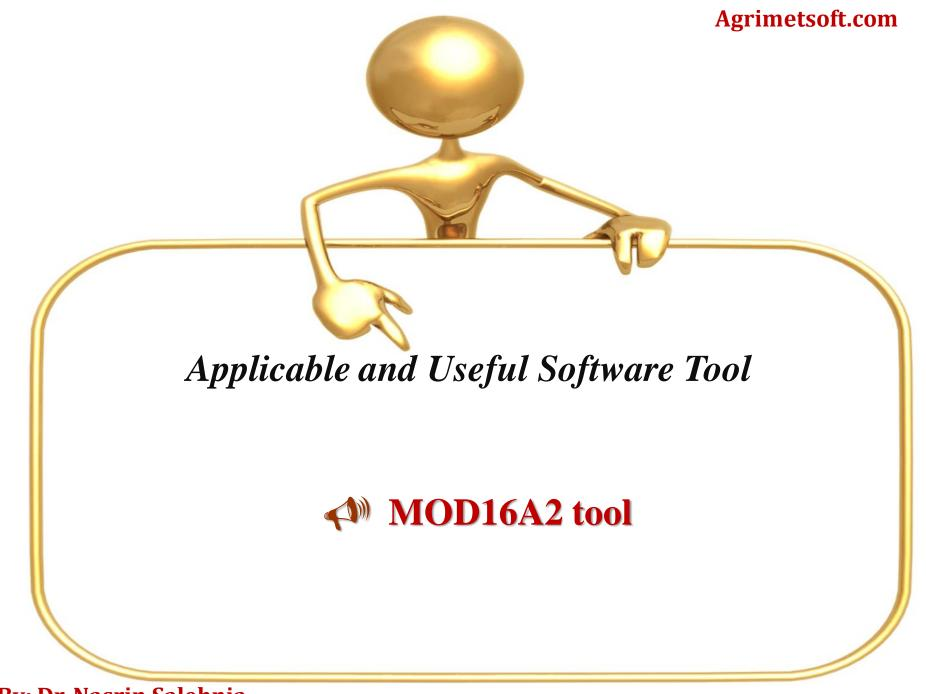


Fig. 1 The selectd area in the Khuzestan province which is planted by sugarcane



By: Dr. Nasrin Salehnia

## MOD16A2 Tool

	AET By Modis Product(MOD16A2)	_ 🗇 🗙
<b>☑ ひ ◎ ≗  ☑</b>	OF 1	7
Extract Pointy Data Extract Regionally Data		_
Files	Data	
Tools Use Saved Regions   keshVAsanat	Tiff Image	
✓ Use Decimal Coordinates		
Latitude Longitude		
Degree Degree  Latitude Minute Longitude Minute	r Variable	
Secound Secound	● ET 500m ○ ET QC 500m	
Export Table Export Data To File To File To Tiff	○ LE 500m ○ PET 500m ○ PLE 500m	
	O PLE SOUTH	

Fig. 2 The Main screen of the MOD16A2 tool

#### MOD16A2 Tool

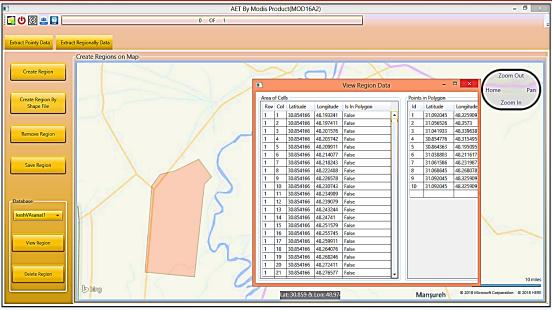


Fig. 3 Create a region on the map for extracting MOD16A2 data.

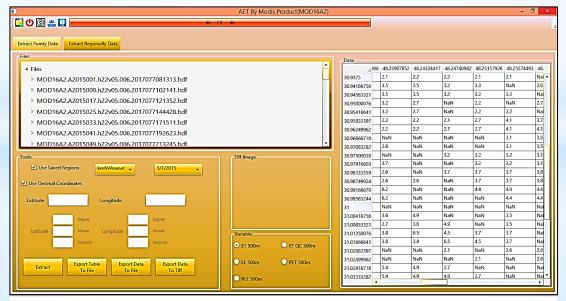


Fig. 4 Load the hdf files of the selected region from MOD16A2 data.

#### MOD16A2 Tool

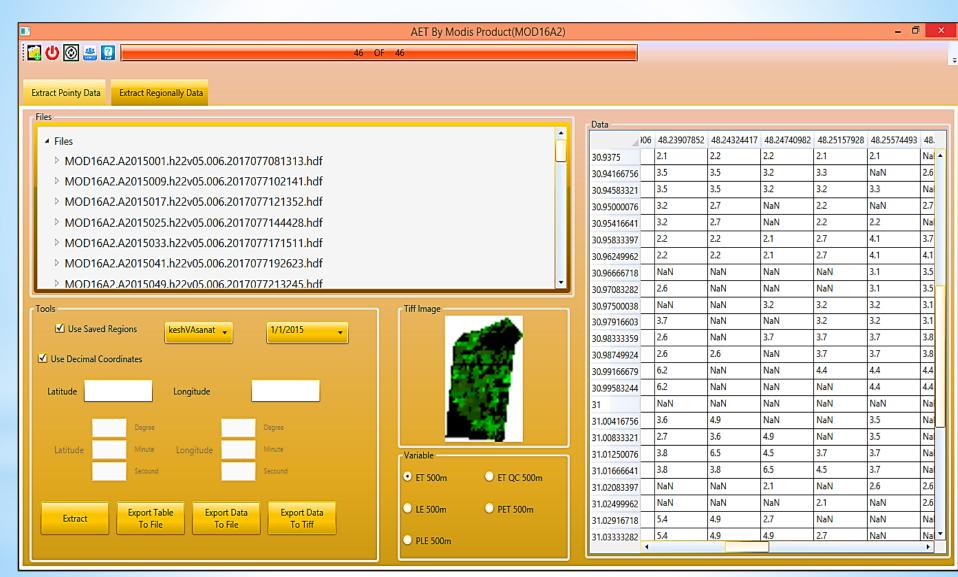
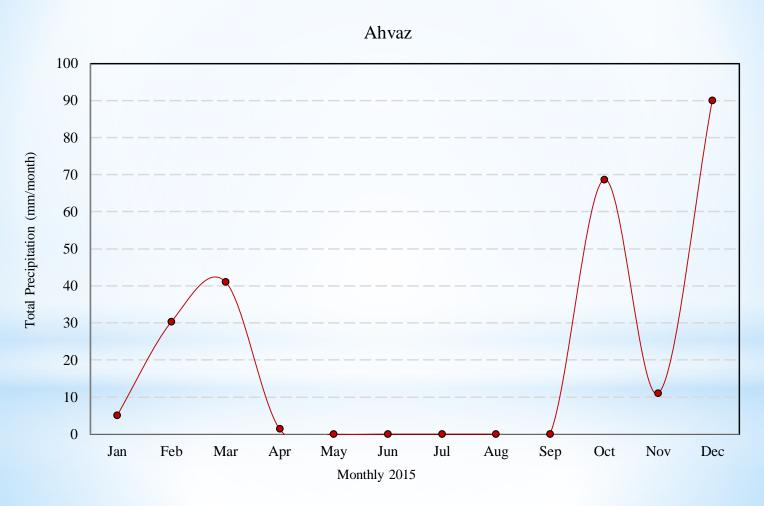
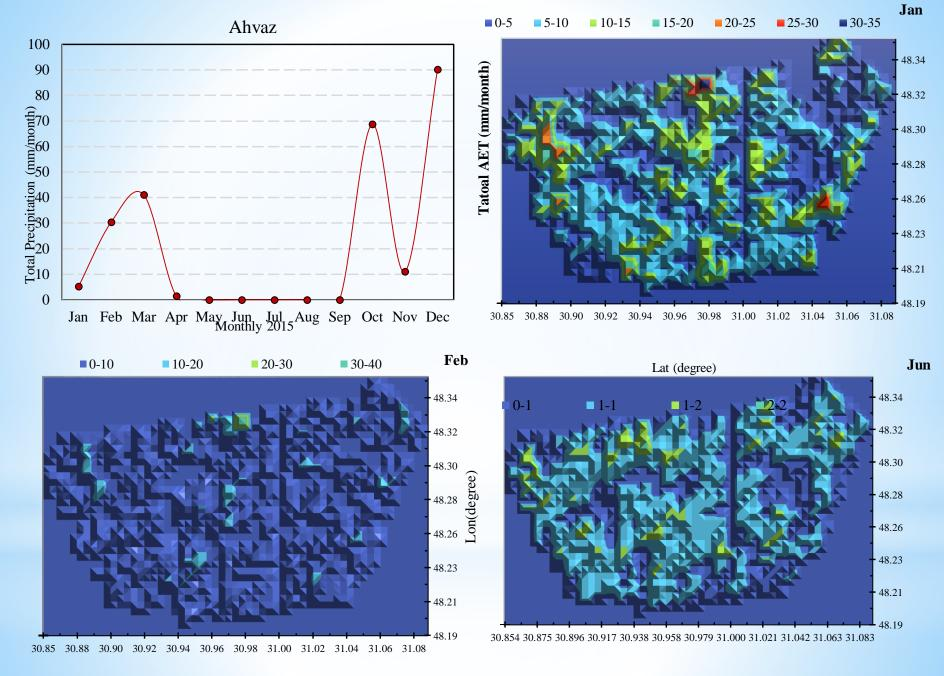


Fig. 5 All the AET data of the selected region is presented in the right table.

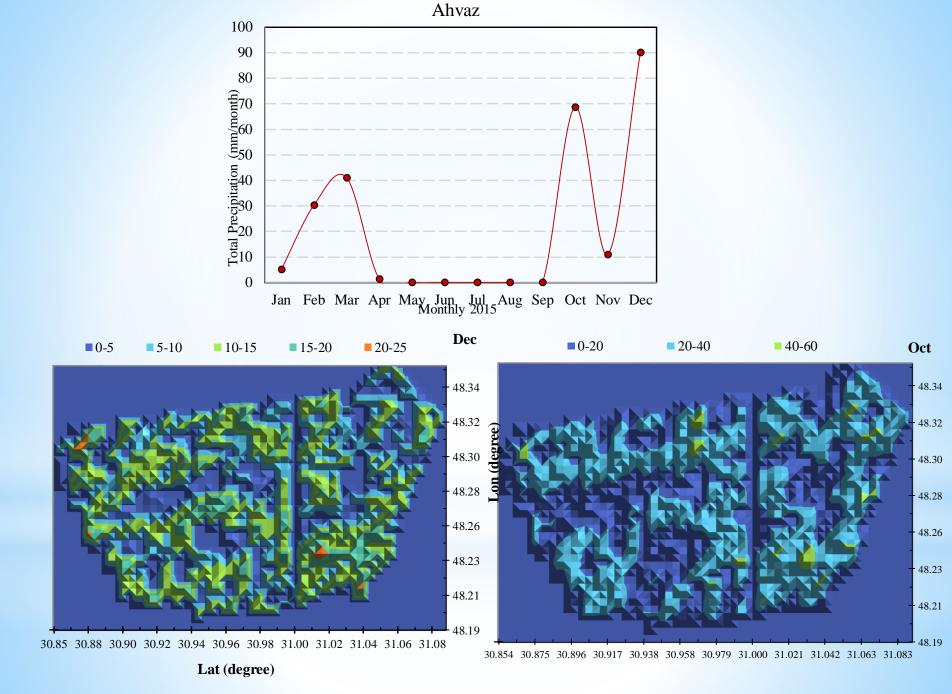
#### Results and Discussion

The nearest station to the selected field is the Ahvaz synoptic station.





Lat (degree)



#### Conclusion

- ✓ Estimation of Actual Evapotranspiration (AET) is of vital importance in water resources management and planning in Iran.
- ✓ Calculating AET from direct and indirect methods are not easy and normally costly and time-consuming. So, remote sensing products are preferable.
- ✓ we developed a tool for extracting MOD16A2.
- ✓ The maximum amount of AET is equal to 60 mm/month and was happened in Oct., also the maximum amount of total precipitation was happened in Oct. and Dec. at 2015 with the amount of 91 and 63 mm/month.

#### Conclusion

✓ The archived results showed that we can use the tool for extracting AET and other variables including ET, PET, and LE.

# Thanks for your attention